

City of Tulsa FILM PERMIT APPLICATION

Summary of Production

Production Title: Reservation Dogs: Season Two - Block One	Date(s) of Project: March 21 - April 1, 2022	
Location:Starting Address: <u>505 E 36th St N</u>	Council Districts: 4, 1	
Ending Address: <u>1611 S Riverside Dr</u>		
Film Description: Filming of the second season of Reservation Dogs	2	
Production Category: Episodic Television,		
Production Includes: <u>Public Right-of-Way, Public Park, Street Closure, Camera Vehicles, Drone, Private</u> <u>Property, Intermittent Traffic Control, Tent/Canopy,</u>		
Number of Crew/Cast: <u>150</u> Number of Crew/Cast Vehicles: <u>100</u>	Number of Equipment Vehicles: <u>25</u>	

Production Manager, Applicant and Location Manager Information

Production Company:	Minim Productions, Inc	Website: NA
Production Manager:	Kate Dean	
Email: NA		Phone: (646) 325-5380
Applicant Name:	Dylan Brodie	
Email: dylanbrodie@	gmail.com	Phone: (918) 576-1606
Location Manager:	Chris Kucharski	
Email: kucharski.chri	s@gmail.com	Phone: (405) 205-0424
On-site Contact:	Dylan Brodie	Mobile: (918) 576-1606
Billing Contact:	Dylan Brodie	Phone: (918) 576-1606
Billing Address:	698 W 6th ST , Ramona OK 74061	

Event Timeline and Lane/Street Closure Information

Production Starts:	Date: 03/21/2022	Time: <u>6 am</u>	
Street Closure for Production Start:	Date: <u>03/21/2022</u>	Time: Varies	
Street(s) to be Closed for Production Start:	See Maps and Schedul	<u>e</u>	
Intermittent Traffic Control Only:	Date: <u>03/21/2022</u>	Time: <u>Varies</u>	
Street(s) to be Used for Intermittent Traffic (Control Only: See Maps	and Schedule	
Production Ends:	Date: <u>04/01/2022</u>	Time: <u>11:59pm</u>	
Street Reopens after Production Ends:	Date: <u>04/01/2022</u>	Time: <u>Varies</u>	
Using Traffic Control Barricade Company?	No <u>Contact, EMail and</u>	<u>l Phone:</u> <u>NA</u>	
Equipment Setup: Date: Tim	e: Equipment Pi	ckup: <u>Date:</u>	Time:

Secondary Permits Required

Tent/Canopy: <u>Tent or groupings Less than 400 sf</u> Provider and Phone: (5) 10X10 Production Co owned Use of fireworks, rockets, lasers, or other pyrotechnics: <u>No</u>

Provider and Phone: <u>NA</u>	
Drone: <u>Yes</u> Drone Ope	rator: <u>Commercial Operator</u>
Use of any signs, banners, decorat	ions, or special lighting: No
Crew/Cast Parking Type: Street, F	Paved Lot
City, County, River or Private Park:	Yes Name of Park and Location: River Parks East Trail by Cry Baby Hill Spoke with Ryan Howell from River Parks (918) 596-2008
Portable Toilets: Yes	Provider and Phone: Fin Studio Rentals (405) 205-6959
Equipment Setup: Date:	Time: Equipment Pickup: Date: Time:
Security/Police: Yes	Contact and Phone: TPD Special Events Unit (918) 586-6054
Medical/First Aid Services: Yes	Contact and Phone: Kenneth Montgomery (918) 760-1596
Fire Department: <u>No</u>	Contact and Phone: <u>NA</u>
Mitigation of Impact	

Please describe your plan for cleanup and removal of recyclable goods, waste and garbage during and after your event:

Locations department and production assistants will sweep for trash and properly dispose of the bags.

Number of Trash Receptacles: <u>6</u> Number of Dumpsters: <u>1</u> Number of Recycling Containers: <u>4</u>

Presented Event Concept to: Tulsa Film Office

Avidavit of Applicant

I certify that the information contained in this Application is true and correct to the best of my knowledge and belief. That I have read, understand, and agree to abide by the rules and regulations governing this Event. I agree to comp with all requirements of the City, County and State, and any other regulatory entity related to this Event. I agree to pay and be financially responsible for any costs and fees that may be incurred by the City of Tulsa due to the Event further agree to indemnify and hold harmless the City of Tulsa, and all City of Tulsa officers, employees, agents, representatives, from any claims (including cost of defending such claims) or damages that may arise from activitie related to the Event. I understand that a Permit does not excuse my failure to comply with orders of law enforcemer personnel, firefighters, City Event personnel, or emergency workers, and does not provide immunity from civil claim of third parties that are based upon injuries sustained at, or in conjunction with this Event.

Initials: On File

For City of Tulsa Special Events Committee Use Only				
Date received: 03/12/20	22 Date routed:	03/15/2022	Date for review:	03/20/2022
Special Events Committee	e Recommendation:		Pending:Yes 🗌	No 🗌
Date routed to Mayor:		Mayor's Recomn	nendation: Yes 🛛	No 🔲
Date routed to Council:		City Council App	roval: Yes 🛛	No 🗆
Date Permit Issued:		Comments:	Form revised 03/1	15/2022.

Reservation Dogs Season Two – Block One – Tulsa Location List & Game Plan

Reservation Dogs – Season Two – Block One (March 21st - April 1st) Schedule (March 23 & 24 in Tulsa – remainder of our filming is elsewhere in OK)

LOCATION ONE – March 23rd: Film at: Neighbor for Neighbor - 505 E 36th St N, Tulsa Contact - Shawn Shauinger: 918.425.4141 Basecamp: Parking lot at location Times: TBD

We will be outside of Neighbor for Neighbor for the first part of the day of filming and then inside for the remainder of the day. We will likely need **Two TPD Officers** for the first part of the morning. Our world will be entirely contained within the enormous parking lot within the property.

LOCATION TWO – March 24th:

Film at: Gilcrease Roads Contact – Skipper Bain Basecamp: Located along Gilcrease Expy Times: TBD

Our basecamp world will need to string along **Gilcrease Expy between N 41**st **W Ave & N Osage Dr**, so we would ideally own the stretch like we did last year during our previous process trailer day with a TPD Officer at either end of the Gilcrease Expy.

We will first be filming single lane process trailer work with a TPD rolling roadblock along N 41st W Ave between Gilcrease Expy and 43rd St N.

Five TPD Officers will be needed overall for our time on the roads (two of the five will be locking down the Expy at either end).

We then film a single lane free driving vehicle without a process trailer heading north along N 52nd W Ave starting at 43rd St N until the vehicle reaches the Black Dog Fire Department to turn around for another pass. A rolling roadblock will provide cover for the vehicle. A drone will be used to film the vehicle, as well.

We then company move to:

LOCATION THREE – March 24th:

Film at: Riviera Apartments - 1611 Riverside Dr, Tulsa Contact - Group M Investments: 918.627.5446 Basecamp: 1416 S Cheyenne, Tulsa, OK 74119 Times: TBD

We will end our day at the Riviera Apartments:

Two TPD Officers will follow us to the Riviera Apartments in case we need to slow down the road outside of the complex.

We will film within the apartment complex and our work trucks will park behind the apartment complex at their lot.

END OF BLOCK ONE OF FILMING. FUTURE BLOCKS WILL BE PERMITTED SEPARATELY.

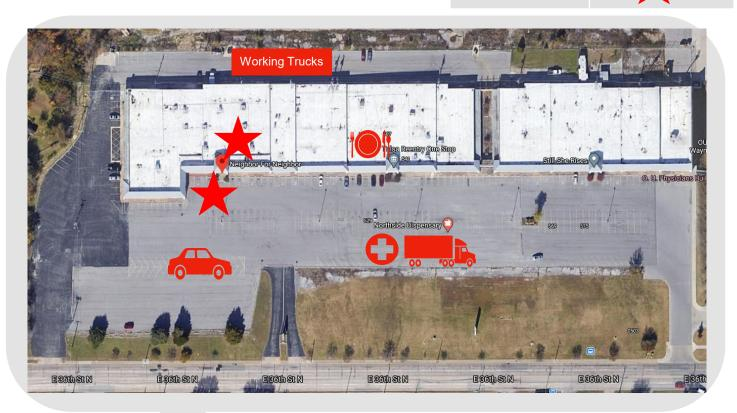


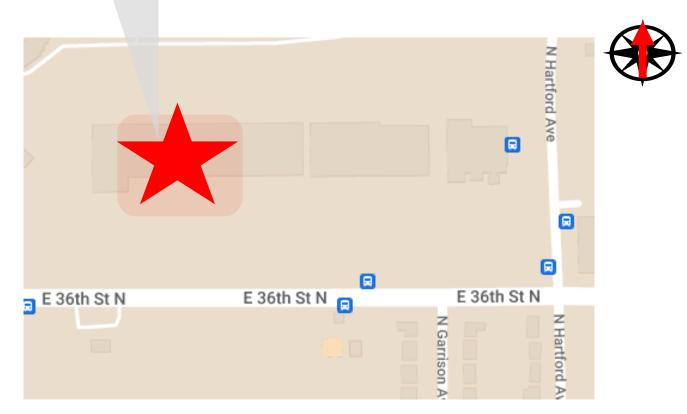
Site Map

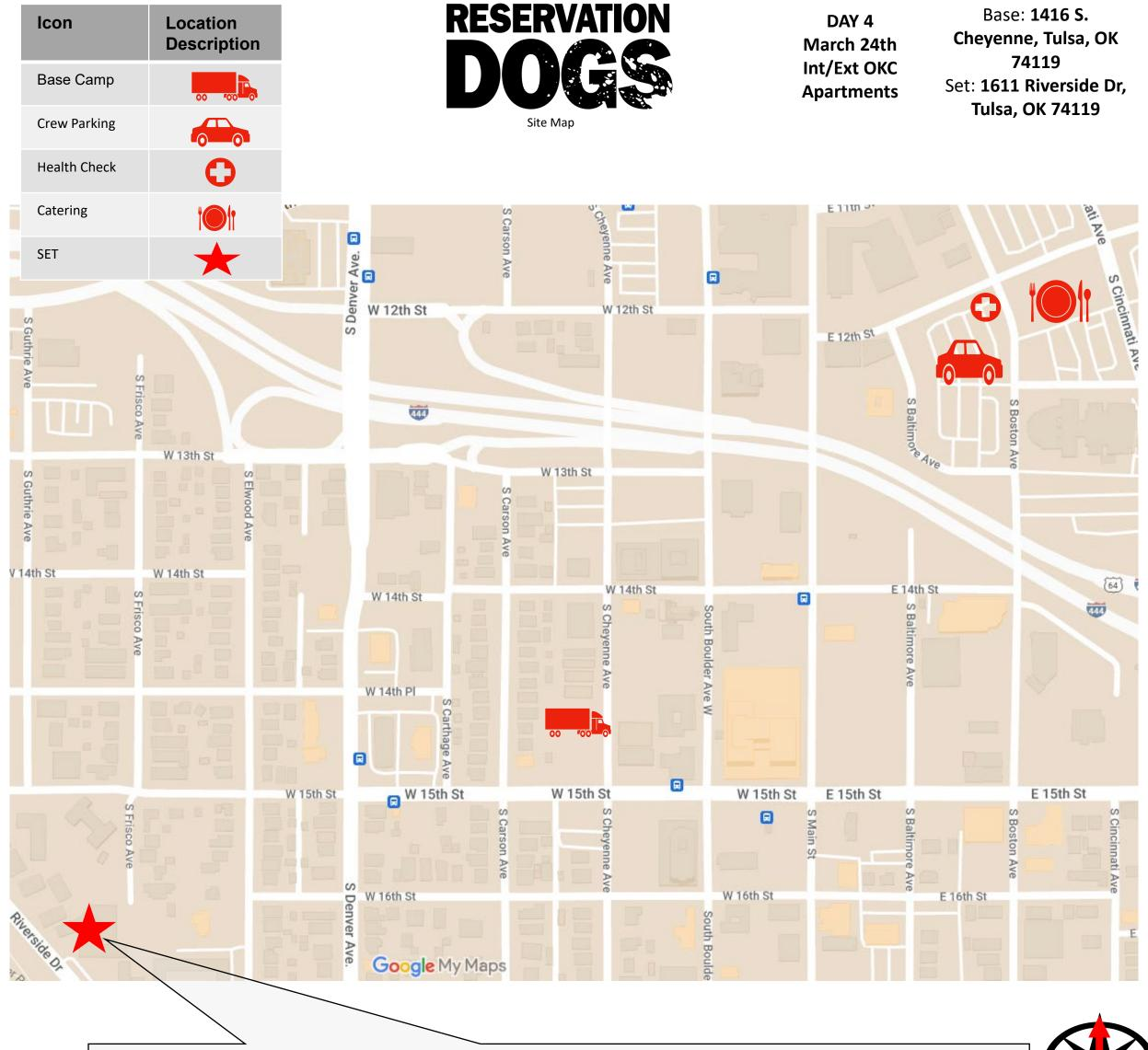
DAY 3 March 23rd Int/Ext IHS Clinic

Base: 505 E 36th St N, Tulsa, OK 74106 Set: 505 E 36th St N, Tulsa, OK 74106

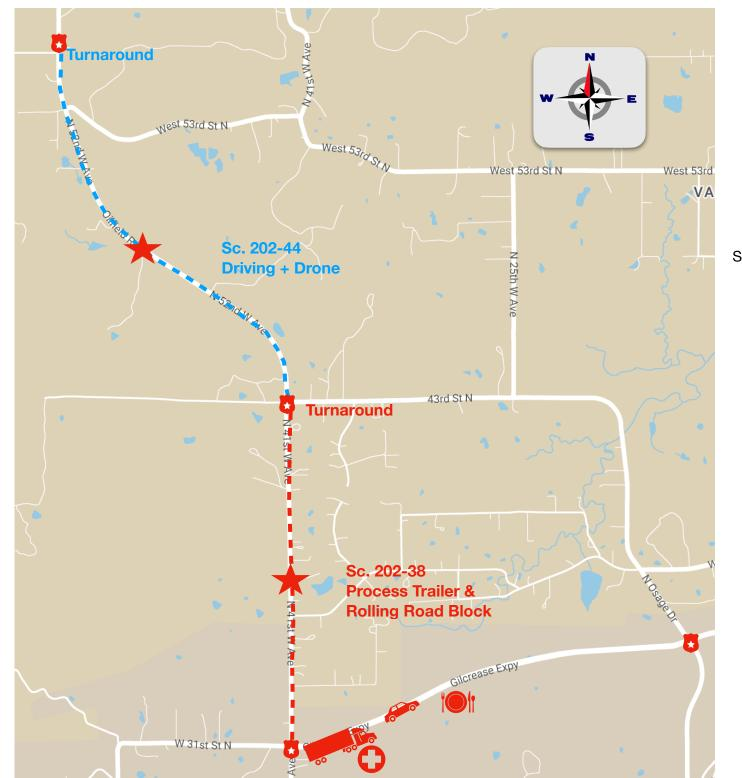
lcon	Location Description
Base Camp	00 700
Crew Parking	
Health Check	0
Catering	
SET	*













Day 4 March 24, 2022

Driving - INT Ford F150/Towing

Base: Gilcrease Expy, Tulsa, OK Set: N 41st W Ave & N 52nd W Ave, Tulsa, OK

Site Map

Icon	Location Description
00 100	Base Camp
	Crew Parking
0	Covid Testing
	Catering
	Driving Route
8	ITC Lockup
(Barricade
*	SET